Volusia County - Half-Cent Projects		
Estimated Cost Summary		
Projects	Es	stimated Cost
Eastside Total Estimated Cost for Water Quality Projects	\$	34,410,000
Westside Total Estimated Cost for Water Quality Projects	\$	81,108,750
Eastside Total Estimated Cost for Top Road Projects	\$	155,210,000
Eastside Total Estimated Cost for Additional Road Projects	\$	184,200,000
Westside Total Estimated Cost for Top Road Projects	\$	102,470,000
Westside Total Estimated Cost for Additional Road Projects	\$	126,640,000
Eastside Total Estimated Cost for Other Transportation Infrastructure Projects	\$	56,311,442
Westside Total Estimated Cost for Other Transportation Infrastructure Projects	\$	21,475,714
TOTAL	\$	761,825,906

	Volusia County - Eastside Water Quality Projects					
Rank	Project Location/Description	Es	stimated Cost			
Water Q	uality - Wastewater Infrastructure					
	Mosquito Lagoon Central Region Projects					
	Nutrient Reduction					
1	Indian Harbor Estates (304 lots)	\$	4,900,000			
2	River Road RV Parks & Seminole Rest State Park	\$	2,310,000			
3	SE Regional WWTP - Advanced Wastewater Treatment and Expansion from 0.6 - 1.2 MGD engr/construction	\$	5,725,000			
Water Q	uality - Stormwater					
	Mosquito Lagoon North Region - Reasonable Assurance Plan (RAP) Projects					
1	10th Street stormwater treatment facility	\$	3,450,000			
2	Diversion of stormwater to existing borrow pit south of NSB airport	\$	700,000			
3	East Indian River Boulevard bioreactor	\$	2,530,000			
	Meanuite Lanson Control Degion - Descendelle Accurate Dian (DAD) Designed					
4	Mosquito Lagoon Central Region - Reasonable Assurance Plan (RAP) Projects	¢	1.075.000			
1	Ariel Canal stormwater treatment improvements	\$	1,675,000			
2	Lighthouse Cove stormwater treatment facility	\$	2,070,000			
	Halifax River - North Peninsula Stormwater Treatment Improvements					
1	Carol Road, Seacrest Drive and Seabreeze Drive – replace existing deteriorated stormwater pipe with exfiltration	\$	1,150,000			
2	trench systems Surfside Drive, Sunny Beach Drive and Seafarers Drive – replace existing deteriorated stormwater pipe with exfiltration trench systems	\$	1,200,000			
3	Oakview Circle, Sunrise Avenue, Morning Star Avenue, Valhalla Avenue and Buckingham Drive – replace existing deteriorated stormwater pipe with exfiltration trench systems	\$	1,200,000			
	Halifax River - B-23 Canal Improvements					
	Pipe B-23 Canal from Commonwealth Boulevard to Farmbrook Road	\$	1,500,000			
		φ	1,500,000			
	Halifax River - Wilbur-by-the-Sea Stormwater Treatment Improvements					
	Raymond Avenue, Cardinal Boulevard, Demotte Avenue, River Point Drive and Curlew Street – replace existing deteriorated stormwater pipe with exfiltration trench systems	\$	1,500,000			
	Tomoka River - Stormwater Treatment Improvements					
	Tomoka River Basin Engineering Study	\$	250,000			
	Tomoka River Basin Recommended Projects	\$	1,500,000			
	Spruce Creek - Stormwater Treatment Improvements					
	Spruce Creek Basin Engineering Study	\$	250,000			
	Spruce Creek Basin Recommended Projects	\$	1,500,000			
Flood M	itigation					
	Flood Mitigation - Property Acquisition and Improvements	\$	1,000,000			
		ψ	1,000,000			
Eastside	e Total Estimated Cost Water Quality Projects	\$	34,410,000			

	Volusia County - Westside Water Quality Projects					
Rank	Project Location/Description	E	stimated Cost			
Water Q	uality - Wastewater Infrastructure					
	Blue Spring Projects					
	Nutrient Reduction					
1	SW Regional WWTP Expansion from 2.7 - 5.0 MGD engr/construction	\$	7,590,000			
2	Unincorporated Priority Focus Areas of Breezewood and Orange City Hills (800 lots)	\$	17,900,000			
	Gemini Springs Projects					
	Nutrient Reduction					
1	Dirksen Drive wastewater main project engr/construction	\$	7,590,000			
2	Lake Marie Estates (770 lots)	\$	17,325,000			
3	Plantation Estates (885 lots)	\$	21,903,750			
Water Q	uality - Stormwater					
	Middle St. Johns, Lake Monroe and Lake Bethel Stormwater Treatment Improvements					
1	Thornby Park Retention Pond Retrofit – Install BAM filter on existing pond outfall and construct new stormwater treatment facility	\$	800,000			
2	Lemon Bluff Road, Children's Way, Clark Street and Enterprise Osteen Road – Install nutrient separating baffle boxes	\$	1,000,000			
	Lake Beresford Stormwater Treatment Improvements					
	Lakeside Drive Stormwater Treatment Facility – Construct stormwater treatment facility with BAM filter and install					
	nutrient separating baffle box	\$	500,000			
	Blue Spring Basin Stormwater Treatment Improvements					
	Blue Spring Basin Retention Pond Retrofit – Install BAM material in existing treatment ponds to reduce nutrient loading into the groundwater	\$	1,500,000			
	DeLeon Springs Stormwater Treatment Improvements					
1	Dawson Brown Road Stormwater Treatment Facility – Construct stormwater treatment facility	\$	700,000			
2	County Road 3 – Install nutrient separating baffle box	\$	300,000			
	Lake Sidney/Diana/Big Lake Outfall Improvements					
	Engineering study of the Lake Sidney/Diana/Big Lake Outfall System from Lake Diana Drive to Enterprise Osteen					
	Road	\$	250,000			
	Construction of recommended projects for the Lake Sidney/Diana/Big Lake Outfall System from Lake Diana Drive to Enterprise Osteen Road	\$	1,500,000			
Flood M	itigation					
_	Flood Mitigation - Property Acquisition and Improvements	\$	1,000,000			
		Ţ	, ,			
	Pooser Park and Industrial Drive Flood Mitigation Improvements					
	New Pooser Park stormwater pump station - retrofit existing Industrial Drive pump station, new forcemain along Rhode Island Avenue to existing pond near Bennet Park	\$	1,250,000			
14/	In Table Failure (ad. One of Water Overlife, Decised)	•	04 400 750			
vvestsid	e Total Estimated Cost Water Quality Projects	\$	81,108,750			

	Project Name	Improvement	Project Location	Est	timated Cost			
IMPACT FEE ZONE 1 - Ormond Beach, Holly Hill, Daytona Beach, South Daytona, Daytona Beach Shores and Port Orange								
1 V	Williamson Blvd	2 to 4 Lane	Strickland Range Rd to Hand Av	\$	8,885,00			
2 L	LPGA Blvd	2 to 6 Lane	Tymber Creek Rd to I-95 Interchange	\$	35,000,00			
3 1	Tymber Creek Rd Extension	New 2 Lane	N of LPGA Blvd to S of SR 40	\$	17,050,00			
4 H	Hand Av	2 to 4 Lane	Williamson Blvd to SR 5A/Nova Rd	\$	24,000,000			
5 1	Taylor Branch Rd	3 to 4 Lane	Dunlawton Av to Clyde Morris Blvd	\$	8,300,00			
otal Esti	imated Cost for Top Projects Impact Fee	Zone 1		\$	93,235,00			
	FEE ZONE 2 - New Smyrna Beach, Edgev SR 44	vater and Oak Hill	Mission Dr/Wallace Rd to Canal St	\$	745,00			
1 \$	· · · ·		Mission Dr/Wallace Rd to Canal St Old Mission Rd to Tatum St	\$,			
1 S 2 J	SR 44	Intersection Improvement			745,000 4,950,000 13,530,000			
1 \$ 2 J 3 F	SR 44 Josephine St/10th St	Intersection Improvement 2 to 4 Lane	Old Mission Rd to Tatum St	\$	4,950,00			
1 S 2 J 3 F 4 S	SR 44 Josephine St/10th St Pioneer Tr/Wallace Rd	Intersection Improvement 2 to 4 Lane Safety & Paved Shoulders	Old Mission Rd to Tatum St I-95 to SR 44 (East)	\$	4,950,00 13,530,00			

Rank	Project Name	Improvement	Project Location	Fe	timated Cost
Turin	10,000 1141110	improvement		23	
MPAC	FEE ZONE 1 - Ormond Beach, Holly Hill	Davtona Beach. South Davtona.	Davtona Beach Shores and Port Orange		
	Tymber Creek Rd	2 to 4 Lane	Peruvian Way to Airport Rd	\$	8,800,000
	Beach St	Raise Road	Pine Tree Dr to Tomoka River bridge	\$	4,000,000
	Dunn Av	2 to 4 Lane	Williamson Blvd to Clyde Morris Blvd	\$	16,500,000
	Dunn Av	New 2 Lane	LPGA Blvd to Tomoka Farms Rd	\$	22,000,000
	LPGA Blvd	2 to 4 Lane	US 92 to Tymber Creek Rd	\$	16,100,000
	Airport Rd (PO)	2 to 4 Lane	Pioneer Tr to Williamson Blvd	\$	14,300,000
	Taylor Rd (CO)	2 to 4 Lane	Tomoka Farms Rd to Summer Trees Rd	\$	20,350,000
	Williamson Blvd (incl I-95 overpass)	2 to 4 Lane	Summer Trees Rd to Madeline Av	\$	27,000,000
	Williamson Blvd	2 to 4 Lane	Madeline Av to SR400/Beville Rd	\$	6,700,000
	Tomoka Farms Rd	2 to 4 Lane	I-4 Overpass to US 92/ISB	\$	6,400,000
	Tomoka Farms Rd	2 to 4 Lane	Taylor Rd to I-4 Overpass	\$	22,800,000
fotal E	stimated Cost for Additional Projects Imp	act Fee Zone 1		\$	164,950,000
MPAC	FEE ZONE 2 - New Smyrna Beach, Edge	water and Oak Hill			
	Pioneer Tr	2 to 4 Lane	Airport Rd to I-95	\$	13,750,000
	Pioneer Tr	Safety & Paved Shoulders	SR 44 (West) to Airport Rd	\$	5,500,000
Total E	stimated Cost for Additional Projects Imp	act Fee Zone 2		\$	19,250,000

Rank	Project Name	Improvement	Project Location	Estimated Cost
	FEE ZONE 3 - Deltona, DeBary, Orange (City and Lake Helen		
1	Howland Blvd	2 to 4 Lane	Providence Blvd to Elkcam Blvd	\$ 11,000,00
2	Veterans Memorial Pkwy Extension	New 4 Lane	Graves Av to SR 472	\$ 15,000,00
3	Veterans Memorial Pkwy	2 to 4 Lane	Harley Strickland Blvd to Graves Av	\$ 9,800,00
4	Providence Blvd	2 to 4 Lane	Ft. Smith Blvd to Howland Blvd	\$ 14,500,00
5	Dirksen Dr	2 to 3 Lane	US 17/92 to I-4	\$ 7,900,00
otal E	stimated Cost for Top Projects Impact Fee	Zone 3		\$ 58,200,00
/IPAC	FEE ZONE 4 - DeLand and Pierson			
IPAC	W. Volusia Bltwy (MLK/Kepler Rd)	Intersection Improvement	SR 44 intersection	\$ 3,500,00
		Intersection Improvement New 2 Lane	SR 44 intersection Victoria Park to SR 472	\$ 3,500,000 \$ 4,900,000
1	W. Volusia Bltwy (MLK/Kepler Rd)	•		+ -,,
1 2	W. Volusia Bltwy (MLK/Kepler Rd) Blue Lake Av Extension	New 2 Lane	Victoria Park to SR 472	\$ 4,900,00
1 2 3	W. Volusia Bltwy (MLK/Kepler Rd) Blue Lake Av Extension Beresford Av Extension	New 2 Lane	Victoria Park to SR 472 South Blue Lake Av to Kepler Rd	\$ 4,900,00 \$ 7,590,00

Rank	Project Name	Improvement	Project Location	Es	timated Cost
IMPAC	T FEE ZONE 3 - Deltona, DeBary, Orange Cit	y and Lake Helen			
	Doyle Rd	2 to 4 Lane	Providence Blvd to Saxon Blvd	\$	16,800,000
	Doyle Rd	2 to 4 Lane	Saxon Blvd to Courtland Blvd	\$	11,400,000
	Doyle Rd	2 to 4 Lane	Courtland Blvd to SR 415	\$	7,800,000
	Saxon Blvd Extension	New 2 Lane	Westside Pkwy to US 17/92	\$	9,900,000
	Westside Pkwy	New 2 Lane	Saxon Blvd to French Av	\$	20,350,000
Total E	stimated Cost for Additional Projects Impac	t Fee Zone 3		\$	66,250,000
	T FEE ZONE 4 - DeLand and Pierson				
	Beresford Av Extension	New 2 Lane	Kepler Rd to SR 44/Summit Av	\$	15,840,000
	MLK Bltwy/Kepler Rd	2 to 4 Lane	SR 472 to US 92	\$	44,550,000
Total E	stimated Cost for Additional Projects Impact	Fee Zone 4	I	\$	60,390,000
Mostei	de Total Estimated Cost for Additional Road	Projecto		\$	126,640,000

Rank	Project Location/Description	Est	imated Cost
	Infrastructure Improvements L.B. Knox Bridge (Highbridge) - Upgrade existing Submarine Cable	¢	225.000
1		\$	225,000
2	Main St Bridge - Upgrade existing Submarine Cable	\$	225,000
3	L.B. Knox Bridge (Highbridge) - Engineering evaluation for upgrade of Bascule Bridge Mechanical Systems	\$	100,000
4	Main St Bridge - Engineering evaluation for upgrade of Bascule Bridge Mechanical Systems	\$	100,000
5	L.B. Knox Bridge (Highbridge) - Construction of upgraded Bascule Bridge Mechanical Systems	\$	600,000
6	Main St Bridge - Construction of upgraded Bascule Bridge Mechanical Systems	\$	600,000
7	Old Dixie Highway - Construct Bicycle Path and replace existing timber wall for erosion protection	\$	350,000
8	Main St Bridge - Replace existing low-rise movable with a mid-rise moveable bridge	\$	35,000,000
load R	econstruction and Improvements		
	Reconstructing County maintained dirt roads by paving - Various Locations per attached list	\$	7,471,442
idewal	Improving County maintained roads by resurfacing - Various Locations Ik Construction and ADA Improvements ADA improvements to County maintained sidewalks - Various Locations	\$	
	Ik Construction and ADA Improvements ADA improvements to County maintained sidewalks - Various Locations Management Improvements		2,500,000
	Ik Construction and ADA Improvements ADA improvements to County maintained sidewalks - Various Locations Management Improvements <u>Mast Arm reconstruction - Coastal Zone</u>	\$	4,100,000
	Ik Construction and ADA Improvements ADA improvements to County maintained sidewalks - Various Locations Management Improvements Mast Arm reconstruction - Coastal Zone Sig No. 325 Richard Petty Blvd @ Aerospace Blvd	\$	4,100,000
	Ik Construction and ADA Improvements ADA improvements to County maintained sidewalks - Various Locations Management Improvements Mast Arm reconstruction - Coastal Zone Sig No. 325 Richard Petty Blvd @ Aerospace Blvd Sig No. 279 Clyde Morris Blvd @ Big Tree Rd	\$	4,100,000 360,000 360,000
	Ik Construction and ADA Improvements ADA improvements to County maintained sidewalks - Various Locations Management Improvements Mast Arm reconstruction - Coastal Zone Sig No. 325 Richard Petty Blvd @ Aerospace Blvd Sig No. 279 Clyde Morris Blvd @ Big Tree Rd Sig No. 303 Williamson Blvd @ Bellevue Av	\$ \$ \$ \$ \$	4,100,000 360,000 360,000 360,000
	Ik Construction and ADA Improvements ADA improvements to County maintained sidewalks - Various Locations Management Improvements Mast Arm reconstruction - Coastal Zone Sig No. 325 Richard Petty Blvd @ Aerospace Blvd Sig No. 279 Clyde Morris Blvd @ Big Tree Rd Sig No. 303 Williamson Blvd @ Bellevue Av Sig No. 451 Tymber Creek Rd @ LPGA Blvd	\$ \$ \$ \$ \$ \$ \$	4,100,000 360,000 360,000 360,000 360,000
	Ik Construction and ADA Improvements ADA improvements to County maintained sidewalks - Various Locations Management Improvements Mast Arm reconstruction - Coastal Zone Sig No. 325 Richard Petty Blvd @ Aerospace Blvd Sig No. 279 Clyde Morris Blvd @ Big Tree Rd Sig No. 303 Williamson Blvd @ Bellevue Av Sig No. 451 Tymber Creek Rd @ LPGA Blvd Sig No. 146 Center Av @ LPGA Blvd	\$ \$ \$ \$ \$ \$ \$ \$	4,100,000 360,000 360,000 360,000 360,000
	Ik Construction and ADA Improvements ADA improvements to County maintained sidewalks - Various Locations Management Improvements Mast Arm reconstruction - Coastal Zone Sig No. 325 Richard Petty Blvd @ Aerospace Blvd Sig No. 279 Clyde Morris Blvd @ Big Tree Rd Sig No. 303 Williamson Blvd @ Bellevue Av Sig No. 451 Tymber Creek Rd @ LPGA Blvd Sig No. 146 Center Av @ LPGA Blvd Sig No. 413 Old Mission Rd @ Josephine St	\$ \$ \$ \$ \$ \$ \$ \$ \$ \$ \$ \$ \$ \$ \$ \$ \$ \$ \$	4,100,00 360,00 360,00 360,00 360,00 360,00
	Ik Construction and ADA Improvements ADA improvements to County maintained sidewalks - Various Locations Management Improvements Mast Arm reconstruction - Coastal Zone Sig No. 325 Richard Petty Blvd @ Aerospace Blvd Sig No. 279 Clyde Morris Blvd @ Big Tree Rd Sig No. 303 Williamson Blvd @ Bellevue Av Sig No. 451 Tymber Creek Rd @ LPGA Blvd Sig No. 146 Center Av @ LPGA Blvd Sig No. 413 Old Mission Rd @ Josephine St Sig No. 334 Williamson Blvd @ Ormond Square Shopping Center	\$ \$ \$ \$ \$ \$ \$ \$ \$ \$ \$ \$ \$ \$ \$ \$ \$ \$ \$	4,100,00 360,00 360,00 360,00 360,00 360,00 360,00
	Ik Construction and ADA Improvements ADA improvements to County maintained sidewalks - Various Locations Management Improvements Mast Arm reconstruction - Coastal Zone Sig No. 325 Richard Petty Blvd @ Aerospace Blvd Sig No. 279 Clyde Morris Blvd @ Big Tree Rd Sig No. 303 Williamson Blvd @ Bellevue Av Sig No. 451 Tymber Creek Rd @ LPGA Blvd Sig No. 146 Center Av @ LPGA Blvd Sig No. 334 Williamson Blvd @ Ormond Square Shopping Center Sig No. 171 Clyde Morris Blvd @ Willow Run Blvd	\$ \$ \$ \$ \$ \$ \$ \$ \$ \$ \$ \$ \$ \$ \$ \$ \$ \$ \$	4,100,00 360,00 360,00 360,00 360,00 360,00 360,00 360,00
	Ik Construction and ADA Improvements ADA improvements to County maintained sidewalks - Various Locations Management Improvements Mast Arm reconstruction - Coastal Zone Sig No. 325 Richard Petty Blvd @ Aerospace Blvd Sig No. 279 Clyde Morris Blvd @ Big Tree Rd Sig No. 303 Williamson Blvd @ Bellevue Av Sig No. 303 Williamson Blvd @ Bellevue Av Sig No. 451 Tymber Creek Rd @ LPGA Blvd Sig No. 146 Center Av @ LPGA Blvd Sig No. 413 Old Mission Rd @ Josephine St Sig No. 334 Williamson Blvd @ Ormond Square Shopping Center Sig No. 171 Clyde Morris Blvd @ Willow Run Blvd Sig No. 284 Clyde Morris Blvd @ Taylor Rd	\$ \$ \$ \$ \$ \$ \$ \$ \$ \$ \$ \$ \$ \$ \$ \$ \$ \$ \$	4,100,00 360,00 360,00 360,00 360,00 360,00 360,00 360,00
	Ik Construction and ADA Improvements ADA improvements to County maintained sidewalks - Various Locations Management Improvements Mast Arm reconstruction - Coastal Zone Sig No. 325 Richard Petty Blvd @ Aerospace Blvd Sig No. 279 Clyde Morris Blvd @ Big Tree Rd Sig No. 303 Williamson Blvd @ Bellevue Av Sig No. 451 Tymber Creek Rd @ LPGA Blvd Sig No. 146 Center Av @ LPGA Blvd Sig No. 334 Williamson Blvd @ Ormond Square Shopping Center Sig No. 171 Clyde Morris Blvd @ Willow Run Blvd Sig No. 284 Clyde Morris Blvd @ Taylor Rd Sig No. 241 Taylor Rd @ Spruce Creek Rd	\$ \$ \$ \$ \$ \$ \$ \$ \$ \$ \$ \$ \$ \$ \$ \$ \$ \$ \$	4,100,00 360,00 360,00 360,00 360,00 360,00 360,00 360,00 360,00 360,00
	Ik Construction and ADA Improvements ADA improvements to County maintained sidewalks - Various Locations Management Improvements Mast Arm reconstruction - Coastal Zone Sig No. 325 Richard Petty Blvd @ Aerospace Blvd Sig No. 279 Clyde Morris Blvd @ Big Tree Rd Sig No. 303 Williamson Blvd @ Bellevue Av Sig No. 451 Tymber Creek Rd @ LPGA Blvd Sig No. 446 Center Av @ LPGA Blvd Sig No. 334 Williamson Rlvd @ Josephine St Sig No. 334 Williamson Blvd @ Ormond Square Shopping Center Sig No. 284 Clyde Morris Blvd @ Taylor Rd Sig No. 241 Taylor Rd @ Spruce Creek Rd Sig No. 268 Clyde Morris Blvd @ Reed Canal Rd	\$ \$ \$ \$ \$ \$ \$ \$ \$ \$ \$ \$ \$ \$ \$ \$ \$ \$ \$	4,100,00 360,00 360,00 360,00 360,00 360,00 360,00 360,00 360,00 360,00 360,00 360,00 360,00
	Ik Construction and ADA Improvements ADA improvements to County maintained sidewalks - Various Locations Management Improvements Mast Arm reconstruction - Coastal Zone Sig No. 325 Richard Petty Blvd @ Aerospace Blvd Sig No. 279 Clyde Morris Blvd @ Big Tree Rd Sig No. 303 Williamson Blvd @ Bellevue Av Sig No. 451 Tymber Creek Rd @ LPGA Blvd Sig No. 146 Center Av @ LPGA Blvd Sig No. 334 Williamson Blvd @ Ormond Square Shopping Center Sig No. 171 Clyde Morris Blvd @ Willow Run Blvd Sig No. 284 Clyde Morris Blvd @ Taylor Rd Sig No. 241 Taylor Rd @ Spruce Creek Rd	\$ \$ \$ \$ \$ \$ \$ \$ \$ \$ \$ \$ \$ \$ \$ \$ \$ \$ \$	4,100,00 360,00 360,00 360,00 360,00 360,00 360,00 360,00 360,00 360,00 360,00

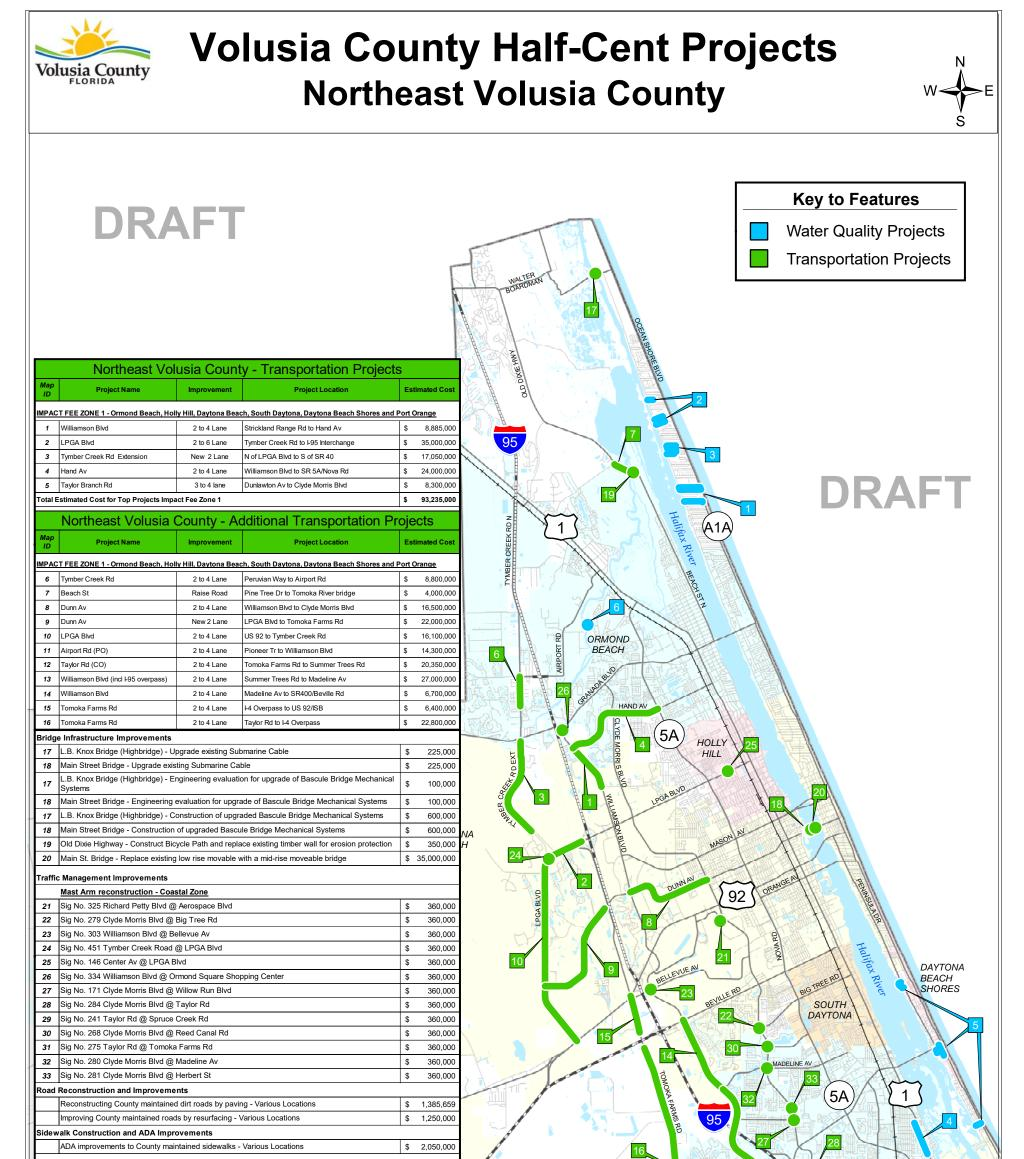
	Volusia County - Westside Other Transportation Infrastructure Projects					
Rank	Project Location/Description	Es	timated Cost			
Bridge	Infrastructure Improvements					
	County Road 3 - Widen bridge to add paved shoulders	\$	400,000			
Road R	econstruction and Improvements					
	Reconstructing County maintained dirt roads by paving - Various Locations per attached list	\$	12,630,714			
	Improving County maintained roads by resurfacing - Various Locations	\$	2,500,00			
idewa	Ik Construction and ADA Improvements					
	ADA improvements to County maintained sidewalks - Various Locations	\$	4,910,00			
		\$	4,910,00			
	ADA improvements to County maintained sidewalks - Various Locations Management Improvements	\$				
	ADA improvements to County maintained sidewalks - Various Locations Management Improvements Strain Pole Box reconstruction		345,00			
	ADA improvements to County maintained sidewalks - Various Locations Management Improvements Strain Pole Box reconstruction Sig No. 217 Amelia Av @ Rich Av	\$	345,000			
	ADA improvements to County maintained sidewalks - Various Locations Management Improvements Strain Pole Box reconstruction Sig No. 217 Amelia Av @ Rich Av Sig No. 306 CR 92 Extension @ Gateway Shopping Center	\$	4,910,000 345,000 345,000 345,000			

	Volusia County - Eastside Dirt Road Reconstruction						
Rank	Dirt Road Segment to be Paved	From	То	Nearest City		tal Cost per ad Segment	
1	Old Tomoka Rd	SR 40	EOM	Ormond	\$	140,503	
2	S. Samsula Dr	SR 44	EOR	Samsula	\$	674,658	
3	Huntings Camp Rd	SR 44	EOR	Samsula	\$	1,404,452	
4	Old Samsula Rd	Taylor Rd	Halifax Dr	Samsula	\$	465,011	
5	Honey Dew Ln	S. Cucumber Ln	S. Samsula Dr	Samsula	\$	136,405	
6	S. Cucumber Ln	SR 44	Honey Dew Ln	Samsula	\$	152,355	
7	Volco Rd	Beacon Light Rd	Cow Creek Rd	Edgewater	\$	626,550	
8	Lingo Grove Rd	Volco Rd	EOM	Edgewater	\$	112,638	
9	Liza Clinton Rd	Volco Rd	EOM	Edgewater	\$	39,390	
10	County Line Rd	US 1	County Line Ditch Rd	Oak Hill	\$	433,571	
11	Old Dixie Ln	County Line Rd	EOM	Oak Hill	\$	84,261	
12	Reed Grove Rd	Stacy Grove Rd	EOM	Oak Hill	\$	279,776	
13	N. Putnam Grove Rd	Flamingo Rd	W. Putnam Grove Rd	Oak Hill	\$	242,450	
14	W. Putnam Grove Rd	N. Putnam Grove Rd	EOM	Oak Hill	\$	173,766	
15	Fullerton Grove Rd	US 1	EOM	Oak Hill	\$	190,106	
16	Shiloh Grove Quarters Rd	N. Putnam Grove Rd	EOM	Oak Hill	\$	102,701	
17	Selleck Av	Glencoe Rd	Oak Ln	NSB	\$	67,306	
18	Hughes Rd.	SR 44	EOR	Samsula	\$	140,636	
19	Martins Dairy Rd	Turnbull Bay Rd	EOM	NSB	\$	165,540	
20	Lettuce Ln	EOM	EOM	Samsula	\$	221,075	
21	Watermelon Ln	EOM	EOM	Samsula	\$	240,386	
22	Pepper Ln	N. Samsula Dr	EOR	Samsula	\$	91,995	
23	Strawberry Ln	EOM	EOM	Samsula	\$	265,690	
24	Parsley Ln	N. Samsula Dr	EOM	Samsula	\$	135,585	
25	Pampas Nursery Rd	N. Samsula Dr	EOM	Samsula	\$	104,493	
26	Poinsettia Dr	EOR	Old Samsula Rd	Samsula	\$	152,750	
27	Palm Dr	Swan Dr	Poinsettia Dr	Samsula	\$	446,586	
28	Orange Dr	EOM	Guava Dr	Samsula	\$	106,716	
29	Swan Dr	Guava Dr	Palm Dr	Samsula	\$	74,093	
					\$	7,471,442	

_	Volusia County - Westside Dirt Road Reconstruction						
Rank	Dirt Road Segment to be Paved	From	То	Nearest City		tal Cost per ad Segment	
1	Wilmhurst Rd	Mercers Fernery Rd	Begin of Pavement	Deland	\$	123,958	
2	Lake Mamie Rd	US 17	EOM	Deland	\$	190,803	
3	Lake Winona Rd	EOP	SR 40	Deleon Springs	\$	973,801	
4	Clifton Rd	Lake Winona Rd	Begin of Pavement	Deleon Springs	\$	408,554	
5	Blackwelder Rd	End of Pavement	Begin of Pavement	Deleon Springs	\$	532,680	
6	Van Hook Rd	Mills Av	EOM	Deleon Springs	\$	155,306	
7	Nine Mile Point Rd	CR 3	Unnamed St	Pierson	\$	1,201,207	
8	UnNamed	Nine Mile Point Rd	EOM	Pierson	\$	124,127	
9	Willow Cove Rd	Nine Mile Point Rd	EOM	Pierson	\$	317,731	
10	Bond Rd	Grand Av	Audubon Av	Glenwood	\$	140,016	
11	Banana St	Grand Av	EOM	Glenwood	\$	139,565	
12	Magnolia Ln	Banana St	EOM	Glenwood	\$	13,635	
13	Guava St	Stone Av	EOM	Glenwood	\$	47,529	
14	Highland Av	Lime St	EOM	Glenwood	\$	68,894	
15	Depot St.	Grand Av	EOM	Glenwood	\$	171,082	
16	Church St.	Grand Av	EOM	Glenwood	\$	116,274	
17	Highland Park Rd Boat Ramp	Audubon Av	EOM	Deland	\$	44,625	
18	Highland Park Rd (south)	Audubon Av	EOM	Deland	\$	48,456	
19	St. Johns River Rd	SR 40	EOM	Astor	\$	165,427	
20	Bert Royal Rd	SR 40	EOM	Barberville	\$	62,286	
21	Seymour Rd	SR 40	EOM	Barberville	\$	42,945	
22	Warrensford Rd	SR 40	EOM	Barberville	\$	98,101	
23	Byrd Rd	SR 40	EOM	Barberville	\$	92,722	
24	Turner Ln.	SR 40	EOM	Barberville	\$	64,950	
25	Jerico Rd	SR 40	EOM	Barberville	\$	99,330	
26	Broad St.	Railroad Av	EOM	Barberville	\$	78,524	
27	Railroad Av	SR 40	Broad St	Barberville	\$	21,923	
28	Murphy Rd	Emporia Rd	Peterson Rd	Pierson	\$	283,976	
29	Hastings Rd	Emporia Rd	EOM	Pierson	\$	46,259	
30	Riley Pridgeon Rd	Shell Harbor Rd	Camp South Moon Rd	Pierson	\$	1,164,245	
31	Volusia Bar Rd	Riley Pridgeon Rd	EOM	Pierson	\$	549,809	
32	Peterson Rd	Riley Pridgeon Rd	Harper Rd	Pierson	\$	416,724	



	Volusia County - Westside Dirt Road Reconstruction							
Rank	Dirt Road Segment to be Paved	From	То	Nearest City		otal Cost per oad Segment		
33	Menton Rd	CR 3	CR 3	Pierson	\$	171,902		
34	Robinson Rd	Braddock Rd	EOM	Pierson	\$	97,681		
35	Cross Branch Rd	EOM	EOM	Deland	\$	232,308		
36	Old Reynolds Rd	SR 11	Reynolds Rd	Deleon Springs	\$	196,816		
37	Like Hires Rd	SR 11	Reynolds Rd	Deleon Springs	\$	271,299		
38	Orange Hammock Rd	SR 11	EOM	Deleon Springs	\$	91,176		
39	Daytona Park Rd	West Parkway	Central Parkway	Deland	\$	119,732		
40	Dahlia Rd	East Parkway	Cental Parkway	Deland	\$	82,263		
41	Cypress Rd (south)	West Parkway	8th Av	Deland	\$	111,844		
42	Central Parkway	US 92	Flamingo Rd	Deland	\$	307,415		
43	Central Parkway	Cypress Rd	Park Lake Dr	Deland	\$	297,780		
44	Camelia Rd	5th Av	East Parkway	Deland	\$	151,792		
45	East Parkway	Aster Ter	Blossom Rd	Deland	\$	537,244		
46	6th Av	E Magnolia Rd	Park Lake Dr	Deland	\$	47,611		
47	9th Av	Azalea Rd	Aster Ter	Deland	\$	573,474		
48	10th Av	Blossom Rd	Aster Ter	Deland	\$	536,005		
49	11th Av	Aster Ter	Cypress Rd	Deland	\$	230,731		
50	Iris Rd	11th Av	9th Av	Deland	\$	42,653		
51	E Jasmine Rd	6th Av	8th Av	Deland	\$	69,585		
52	Laurel Rd	11th Av	E Lake Dr	Deland	\$	153,201		
53	E Magnolia Rd	E Lake Rd	11th Av	Deland	\$	157,539		
54	Nectarine Rd	8th Av	East Parkway	Deland	\$	61,472		
55	E Orange Rd	8th Av	11th Av	Deland	\$	83,728		
					\$	12,630,714		

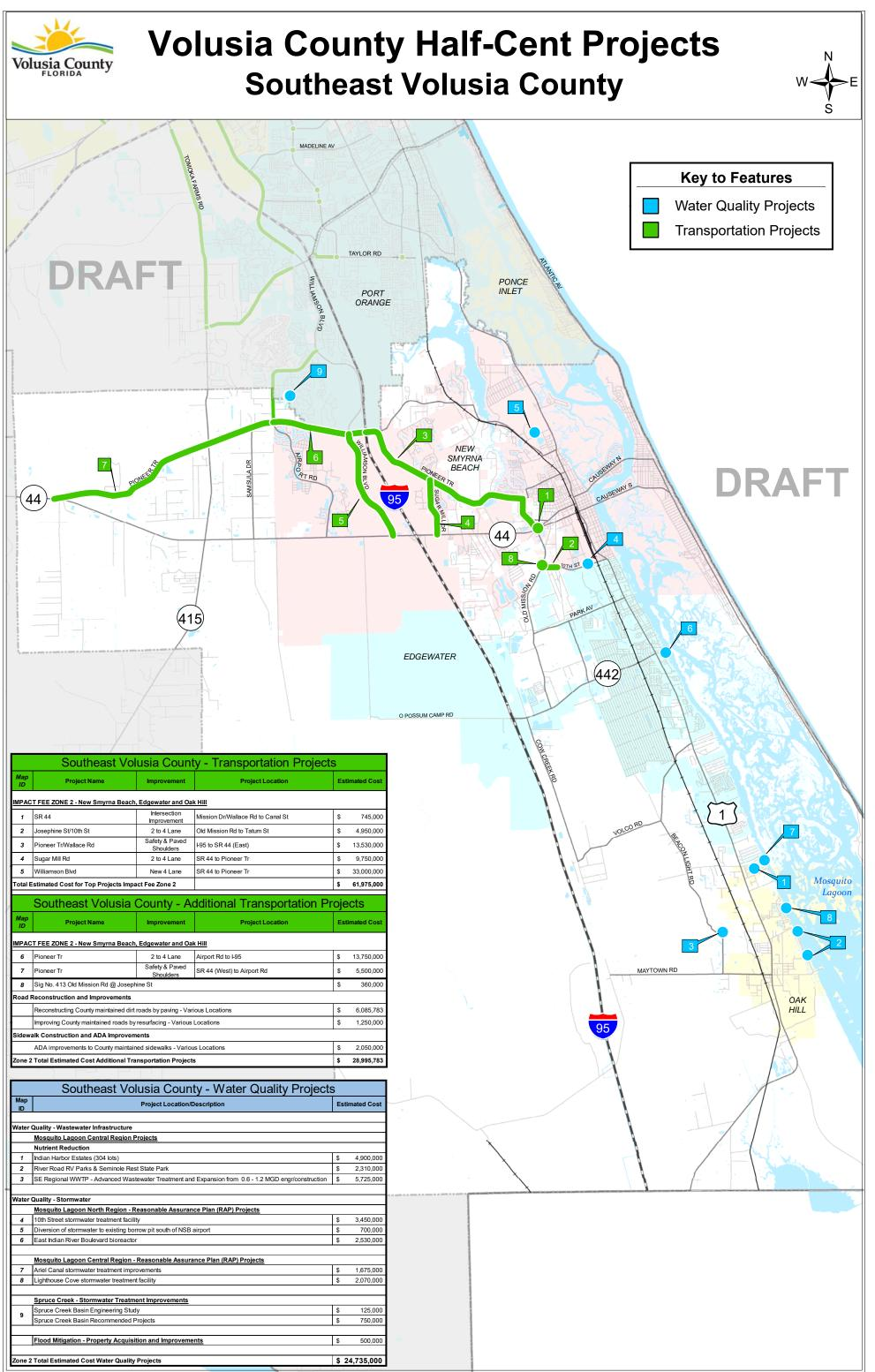


Map ID	Northeast Volusia County - Water Quality Project	1	timated Cost			12	29
טו							
Nate	Quality - Wastewater Infrastructure					THE ADDRESS OF	PORT
	Halifax River - North Peninsula Stormwater Treatment Improvements						S ORANGE
1	Carol Road, Seacrest Drive and Seabreeze Drive – replace existing deteriorated stormwater pipe with exfiltration trench systems	\$	1,150,000			31 11	
2	Surfside Drive, Sunny Beach Drive and Seafarers Drive – replace existing deteriorated stormwater pipe with exfiltration trench systems	\$	1,200,000				
3	Oakview Circle, Sunrise Avenue, Morning Star Avenue, Valhalla Avenue and Buckingham Drive – replace existing deteriorated stormwater pipe with exfiltration trench systems	\$	1,200,000			AIRPORTR	
	Halifax River - B-23 Canal Improvements					AIR	
4	Pipe B-23 Canal from Commonwealth Boulevard to Farmbrook Road	\$	1,500,000	an at 177000			
	Halifax River - Wilbur-by-the-Sea Stormwater Treatment Improvements					E	SA B
5	Raymond Avenue, Cardinal Boulevard, Demotte Avenue, River Point Drive and Curlew Street – replace existing deteriorated stormwater pipe with exfiltration trench systems	\$	1,500,000	1	WER A	AUADA	
	Tomoka River - Stormwater Treatment Improvements				PIO	SWR	78 1 1
6	Tomoka River Basin Engineering Study	\$	250,000				
Ū	Tomoka River Basin Recommended Projects	\$	1,500,000	r			
	Spruce Creek - Stormwater Treatment Improvements						Mar 1
7	Spruce Creek Basin Engineering Study*	\$	125,000				
'	Spruce Creek Basin Recommended Projects*	\$	750,000	5			
	*Cost split between zones 1 and 2						
Flood	Mitigation						

PONC

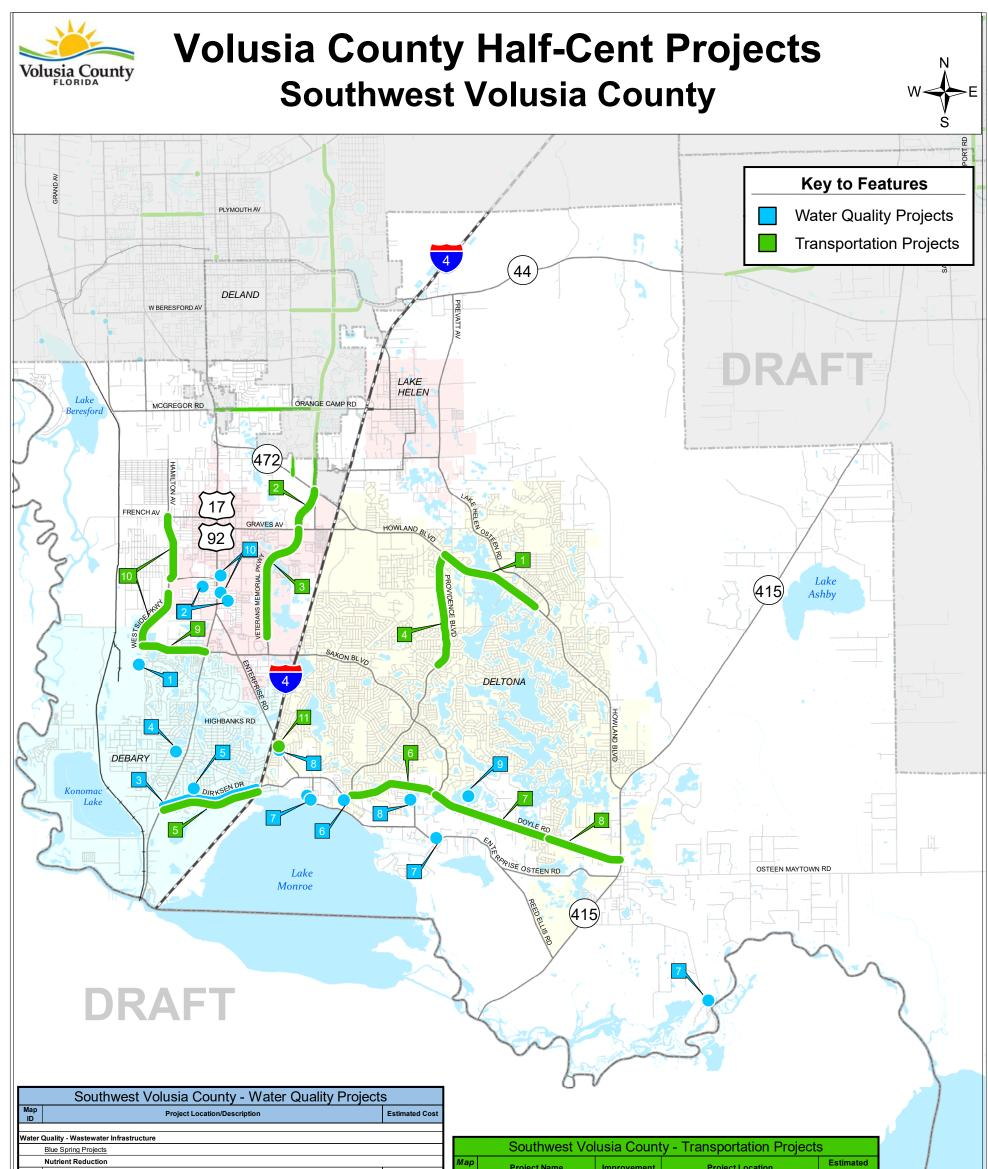
44

Prepared by: Volusia County Public Works Last Data Update: 3/14/19, Road Color Update 4/3/19 \\VGISFile\PWOngoing\Admin\SalesTax\HalfCent2019\



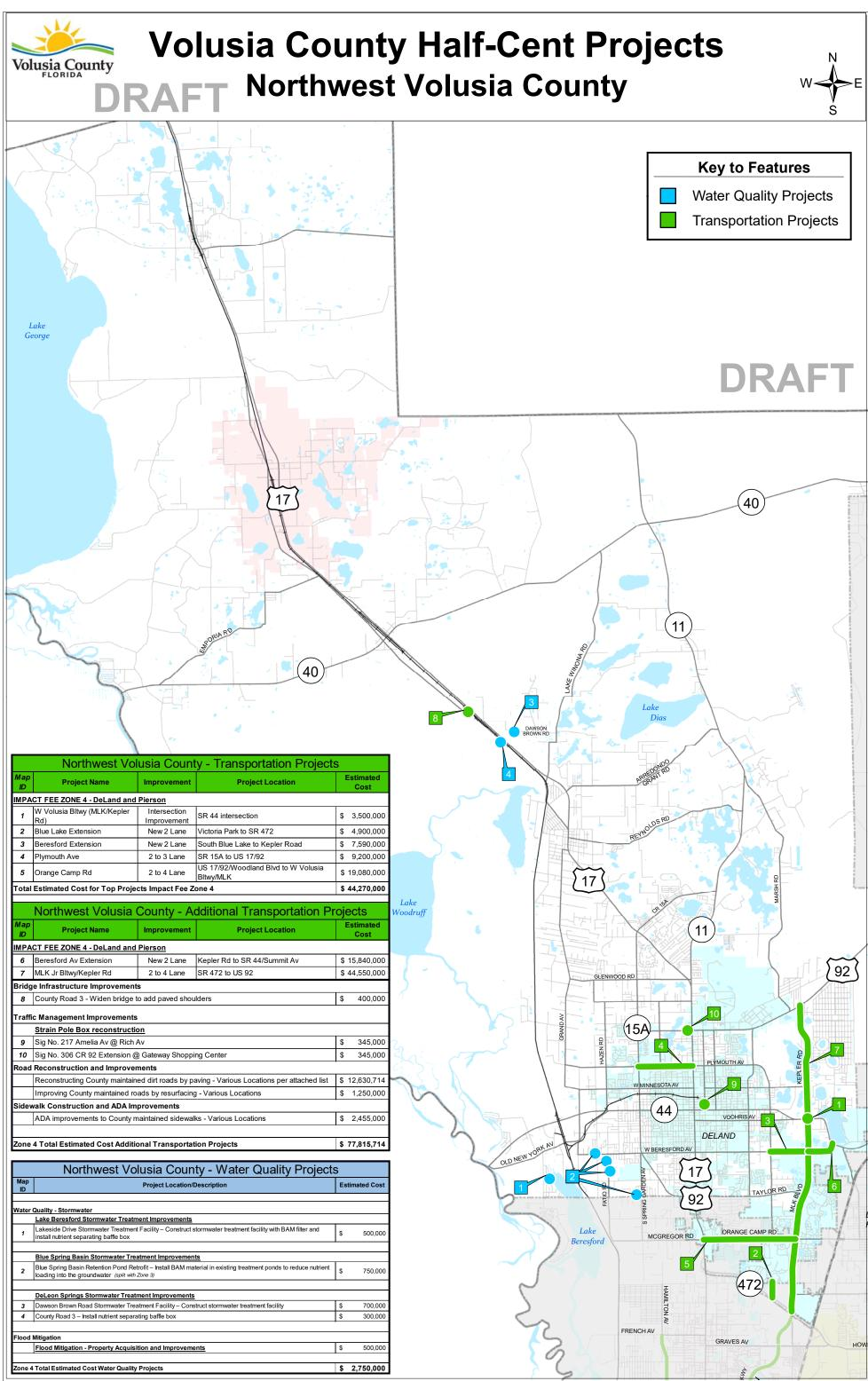
idev	valk Construction and ADA Improvements		
	ADA improvements to County maintained sidewalks - Various Locations	\$	2.050.000
_		Ľ.	
Zone	2 Total Estimated Cost Additional Transportation Projects	\$	28,995,783
		i \	
	Southeast Volusia County - Water Quality Projects	S	
Map ID	Project Location/Description	Est	imated Cost
Wator	Quality - Wastewater Infrastructure		
mater	Mosquito Lagoon Central Region Projects		
	Nutrient Reduction		
1	Indian Harbor Estates (304 lots)	\$	4,900,000
2	River Road RV Parks & Seminole Rest State Park	\$	2,310,000
3	SE Regional WWTP - Advanced Wastewater Treatment and Expansion from 0.6 - 1.2 MGD engr/construction	\$	5,725,000
	•		
Water	Quality - Stormwater		
	Mosquito Lagoon North Region - Reasonable Assurance Plan (RAP) Projects		
4	10th Street stormwater treatment facility	\$	3,450,000
5	Diversion of stormwater to existing borrow pit south of NSB airport	\$	700,000
6	East Indian River Boulevard bioreactor	\$	2,530,000
	Mosquito Lagoon Central Region - Reasonable Assurance Plan (RAP) Projects		
7	Ariel Canal stormwater treatment improvements	\$	1,675,000
8	Lighthouse Cove stormwater treatment facility	\$	2,070,000
	Spruce Creek - Stormwater Treatment Improvements		
		1	125.000
		2	
9	Spruce Creek Basin Engineering Study	\$ \$	750.000
9		\$ \$	750,000
9	Spruce Creek Basin Engineering Study		750,000
9	Spruce Creek Basin Engineering Study Spruce Creek Basin Recommended Projects	\$	

red by: Volusia County Public Works Last Data Update: 3/14/19, Road Color Update 4/3/19 \\VGISFile\PW\Ongoing\Admin\SalesTax\HalfCent2019\ Prepa



Nutrient Reduction	_		Мар	Project Name	Improvement	Project Location	Estimated			
1 SW Regional WWTP Expansion from 2.7 - 5.0 MGD engr/construction	\$	7,590,000	ID	roject Name	improvement	i roject Location	Cost	La		
2 Unincorporated Priority Focus Areas of Breezewood and Orange City Hills (800 lots)	\$	17,900,000	IMP/	CT FEE ZONE 3 - Deltona, De	FEE ZONE 3 - Deltona, DeBary, Orange City and Lake Helen					
			1	Howland Blvd	2 to 4 Lane	Providence Blvd to Elkcam Blvd	\$ 11,000,000	Harn		
Gemini Springs Projects Nutrient Reduction			2	Veterans Memorial Pkwy		0 4 4 00 470				
3 Dirksen Dr wastewater main project engr/construction	\$	7,590,000	2	Extension	New 4 Lane	Graves Av to SR 472	\$ 15,000,000			
4 Lake Marie Estates (770 lots)	ې \$	17,325,000	3	Veterans Memorial Pkwy	2 to 4 Lane	Harley Strickland Blvd to Graves Av	\$ 9,800,000			
5 Plantation Estates (885 lots)	\$	21,903,750	4	Providence Blvd	2 to 4 Lane	Ft. Smith Blvd to Howland Blvd	\$ 14,500,000			
	Ψ	21,000,700	5	Dirksen Dr	2 to 3 Lane	US 17/92 to I-4	\$ 7,900,000			
Vater Quality - Stormwater			Tota	I Estimated Cost for Top Proje	octs Imnact Fee 7	ione 3	\$ 58.200.000			
Middle St. Johns, Lake Monroe and Lake Bethel Stormwater Treatment Improvements			1014				\$ 00,200,000			
6 Thomby Park Retention Pond Retrofit – Install BAM filter on existing pond outfall and construct new stormwater treatment facility	\$	800,000		Southwest Volusia	County - A	dditional Transportation	Proiects			
7 Lemon Bluff Drive, Children's Way, Clark Street and Enterprise Osteen Road – Install nutrient separating baffle boxes	\$	1,000,000	Мар		Improvement	Project Location	Estimated			
Blue Spring Basin Stormwater Treatment Improvements	IMPACT FEE ZONE 3 - Deltona, DeBary, Orange City and Lake Helen									
8 Blue Spring Basin Retention Pond Retrofit – Install BAM material in existing treatment ponds to reduce nutrient loading into the groundwater (<i>split with Zone 4</i>)	\$	750,000	6	Doyle Rd	2 to 4 Lane	Providence Blvd to Saxon Blvd	\$ 16,800,000			
			7	Doyle Rd	2 to 4 Lane	Saxon Blvd to Courtland Blvd	\$ 11,400,000			
Lake Sidney/Diana/Big Lake Outfall Improvements			8	Doyle Rd	2 to 4 Lane	Courtland Blvd to SR 415	\$ 7,800,000			
Engineering study of the Lake Sidney/Diana/Big Lake Outfall System from Lake Diana Drive to Enterprise Osteen Road	\$	250,000	9	Saxon Blvd Extension	New 2 Lane	Westside Pkwy to US 17/92	\$ 9,900,000			
Construction of recommended projects for the Lake Sidney/Diana/Big Lake Outfall System from Lake Diana Drive to Enterprise Osteen Road	\$	1,500,000	10	Westside Pkwy	New 2 Lane	Saxon Blvd to French Av	\$ 20,350,000			
	_		Traffic Management Improvements							
lood Mitigation	11Sig No. 113 Deltona Blvd @ Enterprise Rd\$ 345,00									
Pooser Park and Industrial Drive Flood Mitigation Improvements	Road Reconstruction and Improvements									
New Pooser Park stormwater pump station - retrofit existing Industrial Drive pump station, new forcemain along Rhode Island Avenue to existing pond near Bennet Park	\$	1,250,000								
	<u> </u>		Side	walk Construction and ADA In	nprovements					
Flood Mitigation - Property Acquisition and Improvements	\$	500,000		ADA Improvements to County	maintained sidewa	lks - Various Locations	\$ 2,455,000			
	1						\$ 70,300,000			
one 3Total Estimated Cost Water Quality Projects		78.358.750		3 Total Estimated Cost Addit						

Prepared by: Volusia County Public Works Last Data Update: 3/14/19, Road Color Update 4/3/19 \\VGISFile\PW\Ongoing\Admin\SalesTax\HalfCent2019\



9	Sig No. 217 Amelia Av @ Rich Av	\$ 345,000
10	Sig No. 306 CR 92 Extension @ Gateway Shopping Center	\$ 345,000
Road	Reconstruction and Improvements	
	Reconstructing County maintained dirt roads by paving - Various Locations per attached list	\$ 12,630,714
	Improving County maintained roads by resurfacing - Various Locations	\$ 1,250,000
Sidev	walk Construction and ADA Improvements	
	ADA improvements to County maintained sidewalks - Various Locations	\$ 2,455,000
	•	
Zone	4 Total Estimated Cost Additional Transportation Projects	\$ 77,815,714

Map ID	Project Location/Description	Es	timated Cos
Water	Quality - Stormwater		
	Lake Beresford Stormwater Treatment Improvements		
1	Lakeside Drive Stormwater Treatment Facility – Construct stormwater treatment facility with BAM filter and install nutrient separating baffle box	\$	500,00
	Blue Spring Basin Stormwater Treatment Improvements		
2	Blue Spring Basin Retention Pond Retrofit – Install BAM material in existing treatment ponds to reduce nutrient loading into the groundwater (split with Zone 3)	\$	750,00
	DeLeon Springs Stormwater Treatment Improvements		
3	Dawson Brown Road Stormwater Treatment Facility - Construct stormwater treatment facility	\$	700,00
4	County Road 3 – Install nutrient separating baffle box	\$	300,00
Flood	Mitigation		
	Flood Mitigation - Property Acquisition and Improvements	\$	500,00
Zone /	Total Estimated Cost Water Quality Projects	\$	2,750,00

Prepared by: Volusia County Public Works Last Data Update: 3/14/19, Road Color Update 4/3/19 \\VGISFileVPWOngoing\Admin\SalesTax\HalfCent2019\